# A Pilot Study to Assess the Accessibility of Southwest Iceland's Hiking Trails

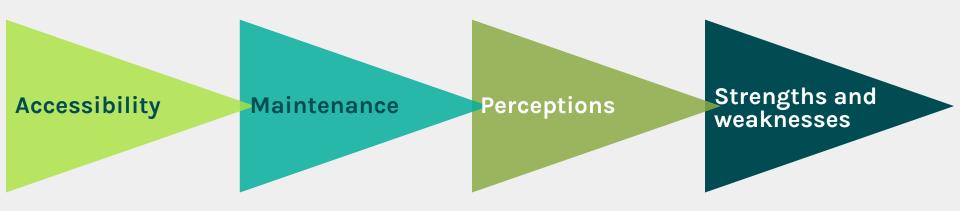
Jesse Abeyta, Smith Edwards, Nicole Jutras, & Gabriel Katz

# There is an opportunity to improve trail accessibility to international tourists

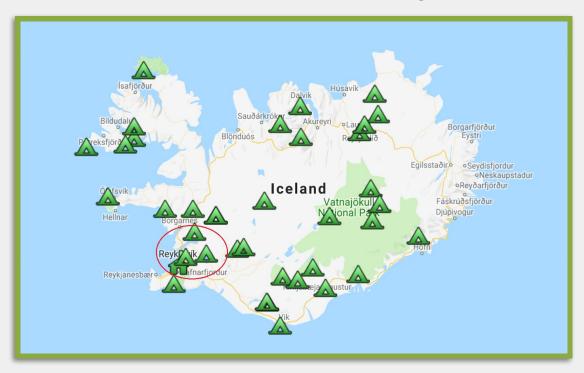




# Evaluate hiking trail markings and signage near Reykjavík to determine trail accessibility to international tourists



# Standards for trail maintenance and stewardship already exist



## Standards for trail maintenance and stewardship already exist



Tourism is a critical component of Iceland's economy



#### Accessibility is complicated



Real Accessibility

Social

**Economic** 

Weather

**Psychophysical** 

**Carrying Capacity** 

### Standards already exist for quality trail maintenance around the world



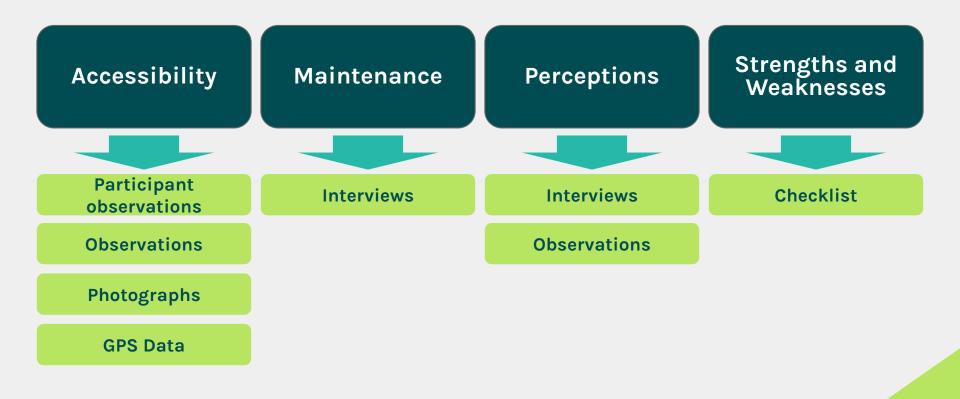








https://www.alpenwild.com/st aticpage/trail-signs-in-the-swi ss-alps/



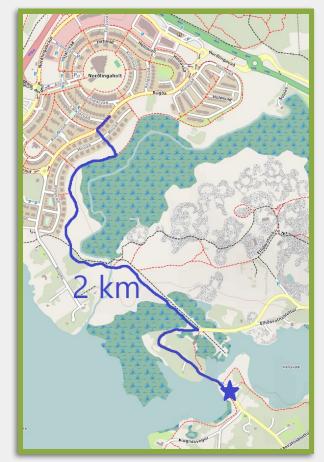
# We found that the trails varied widely in upkeep







Some hikes required considerable walking just to reach the trailhead





https://besthiking.net/hveragerdi-hot-spring-river-tr ail-hiking-iceland/

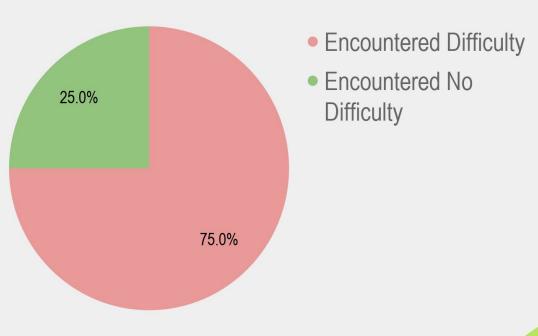
The Environment Agency of Iceland uses Scottish standards for trail creation and maintenance



ttps://www.nature.scot

# International hikers encountered problems navigating the trails






#### Hikers noticed the poor maintenance on Viðey

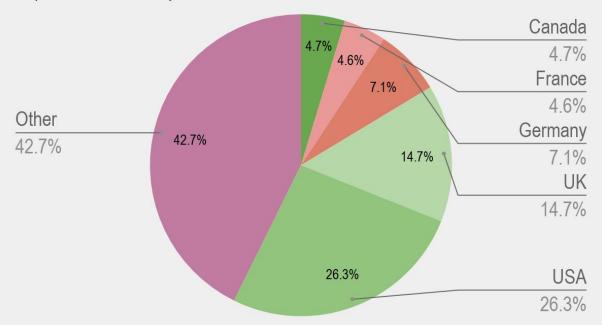


Adopt a set of standards that is universally accepted and understandable for hikers of different nationalities



# Use both English and Icelandic for all trail maps and signs

Top Five Countries by Visitors to Iceland





Use color codes for all trail markers









Develop signs and markers that have long term resilience

A hiking trails project in 2020 could organize a conference of hiking stewards across Iceland



https://ust.is/







http://www.icesar.com/

Hiking in the Reykjavík area can be made more accessible with universal standards

### Acknowledgements